


Wetlands Inventory 1986

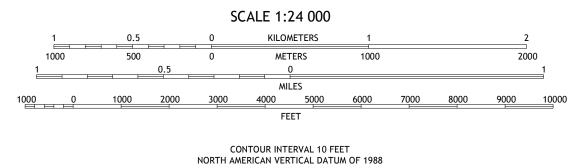
Produced by the United States Geological Survey

Wetlands...

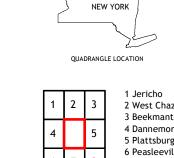


ΧQ

Grid Zone Designation



This map was produced to conform with the National Geospatial Program US Topo Product Standard, 2011. A metadata file associated with this product is draft version 0.6.18



Secondary Hwy

Interstate Route

Ramp